GEODESY AND CARTOGRAPHY

ISSN 2029-6991 print / ISSN 2029-7009 online





UDK 528.381

2012 Volume 38(1): 9–19 doi:10.3846/20296991.2012.679800

# THE UNITED GEODETIC VERTICAL NETWORK OF LATVIA AND LITHUANIA

## Ivars Aleksejenko<sup>1</sup>, Janis Sakne<sup>2</sup>, Maris Kalinka<sup>3</sup>, Martins Reiniks<sup>4</sup>, Ausra Kalantaite<sup>5</sup>, Boleslovas Krikstaponis<sup>6</sup>, Eimuntas Kazimieras Parseliunas<sup>7</sup>, Petras Petroskevicius<sup>8</sup>, Povilas Viskontas<sup>9</sup>

<sup>1, 2</sup>Latvian Geospatial Information Agency, O. Vācieša street 43, LV-1004 Riga, Latvia <sup>3, 4</sup>Riga Technical University, Kalku street 1, LV-1658 Riga, Latvia <sup>5, 6, 7, 8, 9</sup>Vilnius Gediminas Technical University, Saulėtekio al. 11, LT-10223 Vilnius, Lithuania E-mails: <sup>1</sup>ivars.aleksejenko@lgia.gov.lv; <sup>2</sup>janis.sakne@lgia.gov.lv; <sup>3</sup>maris.kalinka@rtu.lv; <sup>4</sup>martins.reiniks@rtu.lv; <sup>5</sup>ausra.kalantaite@vgtu.lt; <sup>6</sup>boleslovas.krikstaponis@vgtu.lt; <sup>7</sup>eimis@vgtu.lt (corresponding author); <sup>8</sup>petras.petroskevicius@vgtu.lt; <sup>9</sup>povilas.viskontas@vgtu.lt

Received 25 October 2011; accepted 21 March 2012

**Abstract.** A unified and continuous national vertical network is the back-bone for geodesy, cartography, civil engineering and global positioning. International institutions are working to reach homogenous and unified vertical datum all around the globe. Levelling evaluation on the border between Latvia and Lithuania is of particular interest. Connection between vertical networks is made in three places, so connecting lines construct the two first order levelling loops. A joined loop adjustment produces a good basis for analysis and evaluation of height connection between Latvia and Lithuania not only as neighbouring countries but also as parties to the EVRS.

Keywords: geodetic vertical network, vertical reference system, levelling.

#### 1. Introduction

The existing levelling networks of Latvia and Lithuania are a part of the United Precise Levelling Network (UPLN). They were developed after the Second World War and no longer fit the nowadays requirements of geodetic control of the countries. Consequently, the project of the Fundamental Vertical Network of Lithuania was initiated (Parseliunas et al. 1998; Buga et al. 1999; Krikstaponis et al. 2007; Zakarevičius et al. 2008). The network was observed in 1998-2007. Connections to Polish and Latvian networks were observed in 2007-2010. Projection and construction works of the Latvian National First Order Levelling Network (NFOLN) commenced in 2000 and finished in 2010 (Celms, Kaminskis 2005; I, II and II 2000). Currently, computing of the networks continues, and discussions on the vertical reference system adoption in each country are taking place as well.

Following the Resolution of the European Reference Frame (EUREF) Symposium adopted in Bad Neuenahr-Ahrweiler in 1998 (Augath *et al.* 2000) – requesting to extend and improve the Vertical Network around the Baltic Sea – both Latvian and Lithuanian geodesists included the new state levelling networks to the United European Levelling Network (UELN) (Ernsperger, Kok 1986; Lang, Sacher 1995; Sacher et al. 1998, 1999; Paršeliūnas et al. 2000).

In order to unify the geodetic datums of Latvia and Lithuania and have a reliable basis for geodynamic studies, it was decided to connect both levelling networks (Paršeliūnas *et al.* 2000; Krikštaponis *et al.* 2011). Thus, the new first order levelling lines Būtingė–Rucava, Joniškis– Eleja and Turmantas–Demene were observed by Latvian and Lithuanian geodesists in 2007–2010. An adjustment of the joint united vertical network was carried out. The main results achieved are presented in this paper.

#### 2. An overview of the Latvian vertical network

Development of the Latvian National First Order Levelling Network (NFOLN) commenced in 2000, and field measurements were finished in 2010 (Celms, Kaminskis 2005). Geodetic measurements were taken by specialists of the Latvian Land Service in 2000–2005 and the Latvian Geospatial Information Agency in 2006–2010. The development of the network and geodetic measurements were undertaken on the basis of technical requirements "I, II and III classes of levelling instruction" (I, II and II 2000). The NFOLN consists of 15 loops of precise levelling lines (Fig. 1).

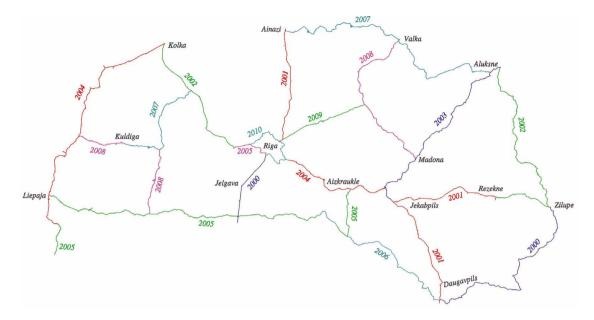


Fig. 1. The first order levelling lines of the Latvian NFOLN and years of field observations

To develop the network, geodetic and gravimetric observations were performed. The general requirement to not exceed the RMS error of 0.5 mm/km of the measured height differences was followed in the course of development of the National First Order Levelling Network.

Digital levels Leica NA3003, Zeiss DiNi12, Zeiss Ni002 and Trimble DiNi0.3 and invar rods with bar code scales Wild GPCL3, Zeiss LD13, Zeiss LD11 and gravimeters *Scintrex CG-3* and *CG-5* were used for measurements. All levelling lines were divided into sections. Section length amounted to approx. 0.5 km in an urban area and approx. 2 km in a rural area. Every section was levelled forwards and backwards.

Differences in section height were corrected adjusting the calibration of levelling rods and temperature. Staff readings were reduced to the staff calibration temperature or +20°C. The temperature correction was computed using the following formula:

$$\delta_c = \Delta h \cdot \left( k_{rod} + k_{termal} \cdot \left( t_m^o - t_{cal}^o \right) \right), \tag{1}$$

where  $\Delta h$  – measured height difference;  $k_{rod}$  – rod length thermal dependency;  $k_{termal}$  – thermal expansion coefficient;  $t_m^o$  – mean temperature during measurements;  $t_{cal}^o$  – calibration temperature.

The refraction effect was minimized by keeping an equal sight distance from a level to a rod (the maximum sight distance was 40 m, but usually – 36 m) and by carrying out measurements at mornings and evenings.

Corrections due to non-homogeneity of the gravitational field were computed on the basis of parameters of real and normal gravitational fields. The gravimetric data and normal gravitational field GRS 80 were used for this purpose (Kaminskis, Forsberg 1996). The gravity acceleration was measured along the precise levelling lines. The distance between gravimetrically measured benchmarks was approximately 1 km in urban areas and 2 km in rural areas. All gravimetric measurements were connected to the Second Order Gravimetric Network, which is constraint by the First (Absolute) Order Network and is realized in IGSN71. No special correction for the tidal effect due to the Moon and the Sun was applied so far.

Geopotential numbers are determined in GRS 80 normal field, applying the new European gravity system and evaluating non-linearity of GRS 80 normal field equipotential surfaces (Moritz 1988). Normal correction computed from formula:

$$f_{ik}^{80} = \frac{1}{\gamma_{80}} (g_{71} - \gamma_{80})_{\nu} h_{ik} - \frac{1}{\gamma_{80\nu}} (\gamma_{80k} - \gamma_{80i}) H_{\nu}, \quad (2)$$

where  $g_{71}$  – gravity value measured in the IGSN71 system;  $h_{ik}$  – measured height difference;  $H_v$  – mean normal height between points;  $\gamma_{80}$  – GRS 80 normal field gravity value on rotation telluroid surface:

$$\gamma_{80} = \gamma_0 - 0.3086 \cdot H, \tag{3}$$

where H – point height rounded till meter. GRS 80 normal field gravity value  $\gamma_0$  computed using the following formula:

$$\gamma_0 = 97802.7 \times (1 + 0.0053024 \cdot \sin^2 B - 0.0000058 \cdot \sin^2 2B), \quad (4)$$

where B – geodetic latitude in the LKS-92 system.

The observed height differences were corrected by temperature and calibration, so the corrected height differences for forward and backward levelling were computed. Mean height difference values were computed and corrected by normal correction  $f_{ik}^{80}$  and the final height differences were computed for all lines of the Latvian National First Order Levelling Network lines.

All levelling lines were reduced to common epoch 2000.0. The empirical Latvian land uplift model was taken into account.

The empirical land uplift model was calculated comparing height differences of common points in two

levelling campaigns. The first was measured in 1929– 1939 and the second in 2000–2010. The empirical model for Latvia showed the land uplift rate of 2 mm per year if to compare the majority of north-western and southeastern areas.

For each nodal point, the speed of the land uplift was calculated and a correction for the measured height difference of a line to the common epoch was computed using a formula (5). Every section was corrected proportionally to the length of levelling.

$$h_{ep} = h_m + (t_{ep} - t_m) \cdot (v_{end} - v_{start}),$$
(5)

where  $h_m$  – measured height difference of line corrected by temperature and staff calibration;  $t_{ep}$  – common reduction epoch 2000.0;  $t_m$  – epoch of measurements taken in the middle of a year;  $v_{end}$  – speed of the land uplift at the end point;  $v_{start}$  – speed of the land uplift at the start point.

The Latvian NFOLN was adjusted using the program HOENA (Schoch 1995).

The allowed misclosures of closed loops (Table 1) were computed with the help of the following formula:

$$f_h = 2 \cdot m_0 \sqrt{L},\tag{6}$$

where  $m_0$  – a priori standard deviation of point heights in mm; L – the loop perimeter in km.

Table 1. Misclosures of loops of the Latvian NFOLN

Loop No.	Actual misclosure, kgal∙mm	Loop perimeter, km	Allowable misclosure, $m_0 = 1.0 \text{ mm}$
1	-2.44	36.800	11.89
2	-7.66	35.500	11.68
3	-18.86	429.800	40.63
4	-15.62	353.300	36.84
5	-16.69	97.000	19.30
6	-11.76	363.200	37.35
7	+1.82	42.700	12.81
8	-7.72	36.400	11.83
9	-15.33	342.400	36.27
10	+4.10	366.900	37.54
11	-7.49	362.800	37.33
12	+33.50	501.600	43.90
13	+12.25	548.500	45.90
14	+11.66	423.800	40.35
15	-9.10	420.600	40.20

Table 2. Datum points of the Latvian NFOLN

Misclosures closest to the allowable value were obtained in loops 5 and 12. Exact reasons are unknown, but we could guess, that misclosure in the loop No 5 emerge because lines of the polygon go through the centre of the capital city Riga, cross river Daugava in two places and river Lielupe in two places as well.

One cross of Daugava is over the Rock Bridge in the centre of Riga but the second one is between moles in the harbour. River Lielupe is crossed over the Lielupes Bridge at the entrance to the city of Jurmala and near the mouth of the Riga Gulf.

The misclosure in the loop No 12 resulted from the lack of experience, because the loop consists of levelling lines, which were established from the very start of all levelling works and depend on local geodynamic individuality. In Soviet times, this polygon did not offer the best results either, thus geodesists made some re-measurements.

Here are the parameters of the adjustment of the Latvian NFOLN with one fiducial point (point code 014----A):

L	<b>.</b> ·
<ul> <li>Number of fixed points:</li> </ul>	1,
- Number of unknowns:	1889,
- Number of measurements:	1904,
- Degrees of freedom:	15,
- Standard deviation (from	
results of the adjustment):	0.870 kgal·mm/km,
<ul> <li>A-posteriori standard</li> </ul>	
deviation referred to	
a levelling distance of 1 km	
(based on actual misclosures):	0.889 kgal · mm,
– The mean value of the standard	
deviation of the adjusted	
geopotential differences:	1.11 kgal∙mm,
– The mean value of the	
standard deviation of the	
adjusted geopotential heights:	8.18 kgal∙mm,
<ul> <li>The greatest value of the</li> </ul>	
standard deviation of the	
adjusted geopotential heights:	12.47 kgal · mm,
– The average redundancy:	0.008.

The adjustment of geopotential height differences of enlarged UELN including new Latvian and Lithuanian levelling networks was performed as an unconstrained adjustment linked to the reference point No 13600 in Amsterdam, the geopotential height of which was set to 0.70259 kgal×m, with normal height at 0.71599 m. The data for initial points of Latvian (Table 2) and Lithuanian (Table 4) vertical networks was received from this adjustment. These datum points were used in the adjustment of the united vertical network of Latvia and Lithuania.

No.	National code	UELN code	LKS-92 coordinates	Geopotential number, $m^2 \cdot s^{-2} \cdot 10^{-1}$	Accuracy of geo- potential number in UELN network, $m^2 \cdot s^{-2} \cdot 10^{-1}$	Normal height, m	IGSN71 gravity acceleration, $m \cdot s^{-2}$
1	012002	2110009	56° 56′ 44.064′ 23° 36′ 46.210′	2.239	0.0138	2.281	9.816420
2	0074	2110262	56° 26′ 16.597′ 21° 33′ 57.398′	49.783	0.0139	50.715	9.816343
3	03150	2110070	57° 46′ 38.465′ 26° 01′ 18.304′	48.937	0.0146	49.847	9.817236

No.	National code	UELN code	LKS-92 coordinates	Geopotential number, $m^2 \cdot s^{-2} \cdot 10^{-1}$	Accuracy of geo- potential number in UELN network, $m^2 \cdot s^{-2} \cdot 10^{-1}$	Normal height, m	IGSN71 gravity acceleration, m·s <sup>-2</sup>
4	001766	2110238	57° 45′ 7.924′ 22° 35′ 48.308′	4.232	0.0147	4.310	9.817144
5	014A	2110281	56° 57′ 16.737′ 24° 06′ 43.893′	5.156	0.0135	5.252	9.816479
6	038-3939	2110087	56° 50′ 18.746′ 26° 12′ 7.821′	138.716	0.0140	141.310	9.816187
7	040-1484	2110340	57° 29′ 40.496′ 27° 20′ 18.772′	153.926	0.0146	156.797	9.816766
8	049-1174	2110366	56° 25′ 20.766′ 28° 03′ 20.514′	128.130	0.0146	130.531	9.815665
9	034-2913	2110323	57° 51′ 45.518′ 24° 21′ 31.032′	6.093	0.0148	6.206	9.817452
10	033-2083	2110322	58° 04′ 32.081′ 25° 11′ 30.075′	71.244	0.0154	72.568	9.817204
11	042538	2110347	57° 33′ 08.763′ 26° 39′ 59.427′	77.341	0.0149	78.782	9.817141
12	006-1684	2110259	56° 04′ 50.446′ 21° 07′ 22.582′	10.980	0.0132	11.185	9.815799
13	026-0718	2110301	56° 21′ 55,157′ 23° 40′ 26,333′	38.670	0.0129	39.394	9.816106
14	046-2285	2110354	55° 42′ 13,666′ 26° 28′ 03,768′	136.431	0.0130	138.997	9.815243
15	035-3433	2110326	57° 52′ 27.015′ 24° 21′ 39.366′	3.336	0.0148	3.398	9.817488
16	044-2128	2110349	57° 46′ 35.152′ 26° 01′ 23.200′	50.146	0.0146	51.079	9.817232

#### End of Table 2

#### 3. An overview of the Lithuanian vertical network

The development of the Lithuanian National Geodetic Vertical First Order Network (NGVN) extended from 1998 till 2007 (Parseliunas *et al.* 1998; Buga *et al.* 1999; Krikstaponis *et al.* 2007). The contracting authority for the network establishment was the National Land Service under the Ministry of Agriculture. The Lithuanian National Geodetic Vertical Network was established following the technical regulation on Requirements for the Lithuanian National Geodetic Vertical Network. The latest requirements on development of vertical networks were considered (European... 2000; Ihde, Augath 2000). The NGVN consists of 5 loops of precise levelling lines (Fig. 2).

To develop the network, data of the geodetic and gravimetric observations were used. Geopotential heights of points were determined from results of the precise levelling and gravimetric data. The ellipsoidal heights of the network points were obtained by means of the GNSS positioning.

The general requirement to not exceed the RMS error of 0.5 mm/km of measured height differences was followed in the course of development of the National Geodetic Vertical First Order Network.

Digital levels *Leica NA3003*, invar precise staffs bar coded staffs *Wild GPCL-3*, GPS receivers *Ashtech Z12*,

Z-Surveyor, Trimble 5700 and gravimeters La Coste & Romberg were used for measurements. All levelling lines were divided into sections. Every section was levelled forwards and backwards. The field measurements of height differences were corrected adjusting the calibration of staffs and temperature. The refraction effect was also taken into account. Corrections due to non-homogeneity of gravitational field were computed on the basis of parameters of real and normal gravitational fields. Sufficiently accurate gravimetric data and normal gravitational fields of Helmert and GRS 80 were used for this purpose. Gravitational acceleration measurements in control gravimetric first order network were performed with La Coste & Romberg gravimeters. Gravimetric observations were tied to the Lithuanian National Zero Order Gravimetric Network, at stations, the absolute gravitational acceleration of which was measured (Paršeliūnas et al. 2010b).

Tides are caused by the tidal effect of the Moon and the Sun (Petroškevičius 2000, 2004; Torge 1989; Petroškevičius *et al.* 2008). They result in periodic fluctuation of height difference between the Earth surface points. On the Lithuanian territory, for the points separated by 2.5 km, the change in height difference caused by the Moon may vary from -0.18 mm to 0.18 mm; and that caused by the Sun – from -0.07 mm to 0.07 mm.

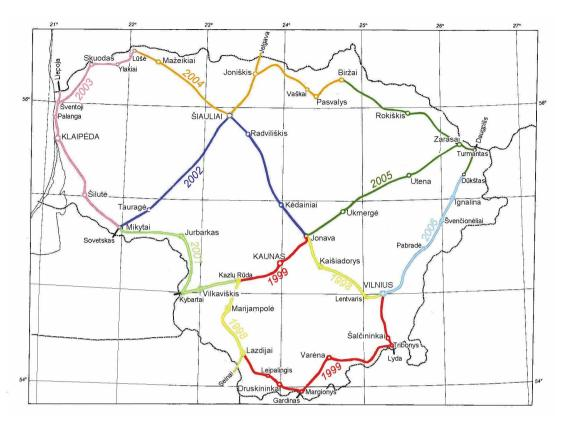


Fig. 2. The first order levelling lines of the Lithuanian NGVN and years of field observations

There are two maximums and minimums during the day time. The largest effect of both celestial bodies is during the full and young Moon phases. Tidal corrections  $\delta_{MS}$  for the height differences were computed using the following formulas:

$$\delta_{MS} = \delta_M + \delta_S,\tag{7}$$

where  $\delta_M$  – correction due to the Moon and

$$\delta_M = v_M S \cos(A_M - A), \qquad (8)$$

 $\delta_S$  – correction due to the Sun:

$$\delta_{\rm S} = v_{\rm S} S \cos(A_{\rm S} - A), \qquad (9)$$

S – line between points of the vertical network in km;  $v_M$  and  $v_S$  – deflection of the vertical due to the Moon and the Sun;  $A_M$  and  $A_S$  – azimuths of the Moon and the Sun, A – azimuth between the points.

Staff readings were reduced to the staff calibration temperature of +20°C (Putrimas 1999; Skeivalas 2000; Skeivalas *et al.* 2009; Zakarevičius, Puzienė 2010; Krikštaponis 2001, 2002; Paršeliūnas *et al.* 2010a). The temperature correction was computed with the help of the following formula:

$$\delta_t = a_m \times \alpha / 2.93,\tag{10}$$

where  $a_m$  – staff reading;  $\alpha$  – equation of temperature dependency of staff invar strip of 2.93 m, which common expression is

$$\alpha = k_1 \left( t_m - 20^\circ \right) + k_2, \tag{11}$$

where  $k_1$  and  $k_2$  – coefficients of equation of staff length thermal dependency, determined at the Finnish Geodetic Institute;  $t_m$  – temperature of invar strip during the levelling.

Staff readings were corrected by staff calibration corrections:

$$\delta_k = k_3 + k_4 a_m + k_5 a_m^2 + \dots + k_N a_m^{N-3}.$$
(12)

Height difference at the station:

$$h'_{s} = (a_{m} + \delta^{a}_{t} + \delta^{a}_{k}) - (p_{m} + \delta^{p}_{t} + \delta^{p}_{k}), \qquad (13)$$

where  $a_m$  and  $p_m$  – backsight and foresight staff readings;  $\delta_t^a$  and  $\delta_t^p$  – temperature corrections for backsight and foresight readings;  $\delta_k^a$  and  $\delta_k^p$  – calibration corrections for backsight and foresight readings.

Height differences were corrected for refraction

$$\delta_r = A \ \Delta t \ S^2 \ h'_s, \tag{14}$$

where A – coefficient;  $\Delta t$  – temperature difference between heights  $Z_2$  and  $Z_1$  above the ground; S – length of collimation line;  $h'_s$  – height difference at the station.

Coefficient *A* was computed as follows:

$$A = \frac{4,76 \cdot 10^{-4}}{Z_2^c - Z_1^c} \left\{ \frac{p^{c+1} - a^{c+1}}{c+1} - Z_0^c(p-a) \right\}, \quad (15)$$

where c – coefficients;  $Z_0$  – levelling instrument height. Values used:  $Z_0 = 1.5$  m,  $Z_1 = 1.0$  m,  $Z_2 = 2.0$  m. The coefficient c was taken from intermediate values derived from the second order conformal transformation. To determine normal height differences of points, it is necessary to evaluate non-paralellity of normal field equipotential surfaces as well as real and normal field non-coincidence. For this purpose, normal corrections for height differences determined by levelling in real gravity field were computed (Petroškevičius 2004; Petroškevičius *et al.* 2008). The gravity value  $g_{71r}$  of the European system at the marks height of the first order network points were computed on the basis of Bouguer anomalies ( $g_p - \gamma_H$ )<sub>2,3</sub>, taken from the gravity map, scale 1:200 000. The gravity value  $g_{71z}$  at the surface was derived from the formula:

$$g_{71z} = (g_p - \gamma_H)_{\delta} + \gamma_H^0 - 0.3086H_z + 0.0419\delta H_z - 14,$$
(16)

where  $g_P$  – free fall acceleration in the Potsdam system;  $\gamma_H$  – normal gravity value of the Helmert's field at the telluroid;  $H_z$  – approximate normal height of the earth's surface;  $\delta = 2.3$  g/cm<sup>3</sup> – the density of the Earth's crust;  $\gamma_H^0$  – normal gravity value at the ellipsoid surface, from the Helmert's formula:

$$\gamma_H^0 = 978030 \times (1+0,005302\sin^2 B_{42} - 0,000007\sin^2 2B_{42}), \quad (17)$$

where  $B_{42}$  – geodetic latitude in the coordinate system of 1942.

Gravity value  $g_{71r}$  at the mark height *H* was computed as follows:

$$g_{71r} = g_{71z} + dg.$$
 (18)  
If  $H_z > H$ , then

 $dg = 0,3086dh - 2 \cdot 0,0419\delta dh, \tag{19}$ 

where  $dh = H_{z} - H$ .

If  $H_z < H$  , then

$$dg = -0,3086dh, (20)$$

where  $dh = H - H_z$ .

Normal height difference in LKS 94 (the Lithuanian Coordinate System of 1994) was determined in the GRS 80 normal field, applying the new European gravity system and evaluating the non-linearity of GRS 80 normal field equipotential surfaces (Moritz 1988). Normal correction was computed using the formula (2), therefore the GRS 80 normal field gravity value  $\gamma_{80}^0$  was computed as follows:

$$\gamma_{80}^{0} = \gamma_{80e}^{0} \frac{1 + k_{80} \sin^2 B_{94}}{\sqrt{1 - e_{80}^2 \sin^2 B_{94}}}, \qquad (21)$$

where  $B_{94}$  – geodetic latitude in the LKS 94 system; normal gravity value at the equator on equipotential ellipsoid surface  $\gamma_{80e}^0 = 978032.67715$  mGal;  $e_{80}$  – the first eccentricity of ellipsoid;  $e_{80}^2 = 0.00669438002290$ ; coefficient  $k_{80} = 0,001931851353$ .

The mean normal gravity value between ellipsoid and telluroid for the territory of Lithuania:  $\gamma_{80\nu}$  = 981 500 mGal.

Free air gravity anomaly of vertical network points:

$$(g_{71} - \gamma_{80}) = g_{71} + \delta g_a - \gamma_{80}^0 - \Delta \gamma_{80}, \qquad (22)$$

where atmospheric gravity correction (Petroškevičius 2004)

$$\delta g_a = 0,874 - 0,99 \cdot 10^{-4} H + 0,356 \cdot 10^{-8} H^2, \qquad (23)$$

and height correction (H in metres) (Torge 1989)

$$\Delta \gamma_{80} = -0.30877(1 - 0.00142 \sin^2 B_{94})H + 0.75 \cdot 10^{-7} H^2.$$
(24)

Observed height differences were corrected by temperature, calibration, refraction and tidal corrections, so the corrected height differences for forward and backward levelling were computed. Mean height difference values were computed and corrected by the normal correction  $f_{ik}^{80}$  and the final height differences were computed.

In summer of 2007, the NGVN was integrated into the UELN (Fig. 3) (Krikštaponis *et al.* 2011).

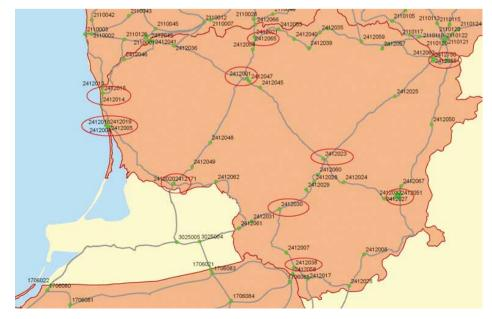


Fig. 3. The Lithuanian NGVN in UELN (red ellipses show the datum points of the NGVN)

Data preparation was divided into a number of steps:

- Computing the gravity values of benchmarks and heights differences,
- Computing the geopotential height differences and geopotential heights of benchmarks,
- Preliminary control and adjustment of the single Lithuania levelling network,
- Detecting the connections with levelling networks of neighbouring countries,
- Encoding the nodal benchmarks according to the coding system of the UELN,
- Adjustment of the total UELN,
- Calculation of normal heights of benchmarks,
- Comparison of the received normal heights with normal heights of the national height system.

Later, the NGVN of Lithuania was also adjusted using the program HOENA (Schoch 1995).

The misclosures of the closed loops are presented in Table 3.

All actual misclosures are below the allowable values. This proves that the right method was used to determine

Table 3. Misclosures of loops of the Lithuanian NGVN

Loop No.	Loop perimeter, km	Actual misclosure, mm	Allowable misclosure, $m_0 = 1.0 \text{ mm}$
1	491.5	+4.29	43.4
2	525.4	-14.80	44.9
3	576.3	-32.83	47.0
4	452.0	+11.66	41.6
5	510.0	+3.04	44.2

the normal height difference and that fieldworks were of the highest quality. Therefore, the misclosure in the loop No 3 is close to the allowable misclosure. Exact reasons are unknown, but we could guess, that big misclosure results from geodynamic processes, because the levelling lines were established in different epochs: 1998, 2005 and 2006.

Below are the parameters of the adjustment of the new NGVN of Lithuania with one fiducial point (point code 73S-0271):

couc / 55 02/1).	
<ul> <li>Number of fixed points:</li> </ul>	1,
- Number of unknowns:	1381,
- Number of measurements:	1454,
<ul> <li>Degrees of freedom:</li> </ul>	73,
- Standard deviation (from	
the results of adjustment):	0.187 kgal·mm/km,
- A-posteriori standard deviation	
referred to a levelling distance	
of 1km (based on actual	
misclosures):	0.722 kgal∙mm,
– The mean value of the standard	
deviation of adjusted	
geopotential differences:	0.22 kgal∙mm,
– The mean value of the standard	
deviation of adjusted	
geopotential heights:	2.02 kgal∙mm,
- The greatest value of the standard	l
deviation of adjusted	
geopotential heights:	2.73 kgal∙mm,
<ul> <li>Average redundancy:</li> </ul>	0.050.

All datum points of the NGVN are presented in Table 4. These datum points were used in the adjustment of the United Network of Latvia and Lithuania.

No.	Name	National code	UELN code	LKS94 coordinates	Geopoten- tial number, $m^2 \cdot s^{-2} \cdot 10^{-1}$	Accuracy of geopotential number in UELN network, $m^2 \cdot s^{-2} \cdot 10^{-1}$	Normal height, m	IGSN71 gravity acceleration, m·s <sup>-2</sup>
1	ŠIAULIAI	55S-0128	2412001	55°54′48.78202″ 23°22′17.18605″	138.795	0.0127	141.402	9.815339
2	VILNIUS	73S-0271	2412002	54°39'11.30417" 25°17'55.19158"	211.797	0.0128	215.801	9.814334
3	MOLAS	25S-1522	2412004	55°43'47.23801" 21°04'58.88606"	4.590	0.0136	4.676	9.815498
4	ŽELVIAI	26V10300	2412015	56°00'41.96954" 21°06'51.86654"	9.126	0.0138	9.297	9.815762
5	MIKYTAI	34V10201	2412020	55°07′54.06812″ 21°57′34.81749″	16.370	0.0116	16.678	9.814947
6	JONAVA	64V217	2412023	55°05′55.95392″ 24°16′20.64503″	67.575	0.0122	68.848	9.814745
7	KAZLAI	53V12421	2412030	54°44′43.61659″ 23°28′14.25382″	63.884	0.0112	65.090	9.814756
8	LAZDIJAI	52V-1021	2412038	54°13'18.96189" 23°30'43.65627"	129.529	0.0105	131.981	9.814077
9	PETRŪNIŠKIS	85V-0739	2412055	55°43'08.70335" 26°14'41.29362"	142.250	0.0136	144.924	9.815321
10	RADIKIAI	56V11	2412065	56°12'13.21889" 23°34'03.21221"	59.636	0.0134	60.754	9.815793

Table 4. Datum points of the Lithuanian NGVN

#### 4. Adjustment of the United Vertical Network of Latvia and Lithuania

In order to unify the geodetic datums of Latvia and Lithuania, to have the reliable basis for geodynamic studies, it was decided to connect both levelling networks. Consequently, the new first order levelling lines Būtingė-Rucava, Joniškis-Eleja and Turmantas-Demene were observed by Latvian and Lithuanian geodesists in 2007-2010. Some data on connecting levelling lines are presented in Tables 5 and 6.

The United Geodetic Vertical Network of Latvia and Lithuania was adjusted using the program HOE-NA developed by the Leipzig department of Bundesamt für Kartographie und Geodäsie (Schoch 1995). The adjustment of geopotential height differences of the United Levelling Network was performed as a constrained adjustment linked to the datum points presented in Tables 2 and 4.

The misclosures of the connecting loops are presented in Table 7.

The actual misclosures are below the allowable values and that proves the high quality of the geodetic measurements performed both by Latvian and Lithuanian geodesists. Below are the parameters of the adjustment of the United Vertical Network of Latvia and Lithuania: . .

- Number of fixed points:	26,
- Number of unknowns:	3281,
- Number of measurements:	3397,

– Number of measurements:

– Degrees of freedom: 116,

- Standard deviation

(from the results of adjustment): 0.534 kgal·mm/km,

UELN code	National benchmark code	Approx. normal height, m Geodetic l		Geodetic longitude				
	Būtingė–Rucava							
2412013	26V-6237	9.36900	56 03 09.97802	21 07 09.22163				
	26V10238	11.72000	56 04 16.70929	21 07 19.04867				
	21L-1684	11.02613	56 04 50.4464	21 07 22.58237				
		Joniškis–Eleja						
2412967	56V10051	39.89800	56 20 52.57184	23 38 30.49239				
2412066	568-335	38.89700	56 21 42.24637	23 39 28.86839				
	02L-0718	39.24405	56 21 55.1571	23 40 26.33				
		Turmantas-Demene						
	03L-0331	137.83819	55 42 44.9058	26 28 14.77				
	03L-2285	138.82556	55 42 13.6655	26 28 03.76				
2413395	95V-0053	139.20100	55 41 29.00782	26 27 36.01				

Table 5. Data on benchmarks of connecting levelling lines

Table 6. Data on height differences of the connecting lines

Start point	End point	Distance, km	Height differences, m (Lithuanian measurements)	Height differences, m (Latvian measurements)	Geopotential number, kgal∙m
		Bū	itingė–Rucava		
26V-1561	26V-6237	1.76	+3.20416		+3.14513
26V-6237	26V10238	2.08	+2.39474	+2.3948	+2.35063
26V10238	006-1684	1.1		-0.8733	-0.85721
		Jo	oniškis–Eleja		
56V10049	56V10051	1.43	0.56092		+0.55060
56V10051	568-335	1.88	-1.00096	-1.00014	-0.98255
568335	026-0718	1.50		-0.37657	0.36965
	1	Turn	nantas–Demene		
046-0331	046-2285	1.21		+0.98737	+0.96913
046-2285	95V-0053	1.60		+0.31743	+0.31157
95V-0053	958-295	0.35	+1.54210	+1.5421	+1.51363

<ul> <li>A-posteriori standard deviation referred to a levelling distance of 1km (based on actual</li> </ul>	
misclosures):	0.816 kgal · mm,
– The mean value of the standard	0 ,
deviation of adjusted	
geopotential differences:	0.65 kgal∙mm,
– The mean value of the standard	
deviation of adjusted	
geopotential heights:	2.75 kgal∙mm,
- The greatest value of the standard	
deviation of adjusted	
geopotential heights:	4.54 kgal∙mm,
<ul> <li>Average redundancy:</li> </ul>	0.034.

Table 7. Misclosures of the connecting loops

Loop	Loop perimeter, km	Actual misclosure, kgal∙mm	Allowable misclosure, $m_0 = 1.0$ mm	
1	640.7	6.76	49.61	
2	548.2	2.47	45.89	

Results of the variance component estimation are given in Table 8.

Adjusted geopotential numbers and normal heights of the border points are presented in Table 9.

#### 5. Conclusions

1. The first step was made in preparation for establishment of the United Vertical Network of Latvia and Lithuania. The levelling data of both countries fit each other with a better than 1 mm accuracy. Misclosures of common loops are 6.76 and 2.47 mm.

- 3. Differences between the United Vertical Network of Latvia and Lithuania and the UPLN height systems at the border points amount to approx. 15 cm.
- 4. The adjustment results are basic for high accuracy over boundary civil engineering projects.
- 5. The adjustment results of the United Vertical Network of Latvia and Lithuania could serve as a basis for the adoption of vertical (height) systems of both countries.

#### Acknowledgements

The National First Order Levelling Network of Latvia is under construction by the initiative of the Latvian Geospatial Information Agency, which implements the governmental politics in the field of geodesy.

The Lithuanian Vertical Network was developed by the Institute of Geodesy, VGTU, under contracts with the National Land Service No 98-3271 and No 2733-MA/68.

Calculations regarding the United Vertical Network of Latvia and Lithuania were performed using resources of the Geodetic Laboratory of the Science Centre for Civil Engineering, VGTU.

### References

Augath, W.; Adam, J.; Boucher, C.; Ihde, J.; Niemeier, W.; Marti, U.; Mierlo, J. Van; Molendijk, R.; Schmidt, K.; Winter, R. 2000. EVS 2000 – Status and requirements, in Veröffentlichungen der Bayerischen Kommission für die internationale Erdmessung der Bayerischen Akademie der Wissenschaften. Heft Nr. 61. München, 96–98.

Country	Number of measurements	Sum of redundancies	Corrected sum of redundancies	Correction factor	A-posteriori standard deviation kgal · mm/km
Latvia	1904	14.5181	30.293	0.4793	0.6923
Lithuania	1493	18.5848	85.707	0.2168	0.4657
Sum	3397	33.1029	116.000		

Table 8. Accuracy of levelling networks of Latvia and Lithuania

**Table 9.** Normal heights of border benchmarks

Point code	Geopotential number kgal∙mm	Normal height m	Standard deviation kgal∙mm
26V10238	11.83571	12.05762	0.52
006-1684	10.97960	11.18544	-
56S335	38.30000	39.01728	0.63
026-0718	38.66980	39.39400	-
046-2285	136.43150	138.99660	_
95V-0053	136.74380	139.31492	0.64

- Buga, A.; Petroskevicius, P.; Sleiteris, E.; Zakarevicius, A. 1999. National report of Lithuania, in *Report on the Symposium* of the IAG Subcommision for the European Reference Frame (EUREF) held in Prague, 2–5 June, 186–189.
- Celms, A.; Kaminskis, J. 2005. Levelling Results of First Order Line Kolka – Rucava, *Baltic Surveying* '05: 165–170.
- Ernsperger, W.; Kok, J. J. 1986. Status and Results of the 1986, in *Adjustment of the United European Levelling Network – UELN-73.* Paper contributed to the Symposium on Height Determination and Recent Crustal Movements in Western Europe. Federal Republic of Germany, Sept., 15–19.
- European Vertical Reference System (EVRS), in Veröffentlichungen der Bayerischen Kommission für die internationale Erdmessung der Bayerischen Akademie der Wissenschaften. Heft Nr. 61. München, 2000, 101–110.
- *I, II and III classes levelling instruction.* Instruction of Latvian Land Service. Riga, Latvia, 2000 (in Latvian).
- Ihde, J.; Augath, W. 2000. The Vertical Reference System for Europe, in Veröffentlichungen der Bayerischen Kommission für die internationale Erdmessung der Bayerischen Akademie der Wissenschaften. Heft Nr. 61. München, 99–101.
- Kaminskis, J.; Forsberg, R. A. 1996. New Detailed Geoid for Latvia, in *Paper for International Symposium on Gravity. Geoid.* and Marine Geodesy. 30 Sept.–5 Oct. 1996. The University of Tokyo, Tokyo. IAG Symp. Series 117, 621–628. Springer. Berlin Heidelberg, 1997. ISBN 3-540-63352-9.
- Krikštaponis, B. 2001. Skaitmeninių nivelyrų NA3003 kolimacijos paklaidos tyrimai, Geodezija ir kartografija [Geodesy and Cartography] 27(1): 36–39.
- Krikštaponis, B. 2002. Skaitmeninio nivelyro Wild NA3003 atskaitos sistemos ypatumų tyrimai, Geodezija ir kartografija [Geodesy and Cartography] 28(2): 39–44.
- Krikštaponis, B.; Aleksejenko, I.; Sakne, J.; Kalinka, M.; Reiniks, M.; Petroškevičius, P.; Paršeliūnas, E.; Viskontas, P.; Kalantaitė, A.; Urbanas, S. 2011. Levelling network connection between Latvia and Lithuania, in 8th International Conference "Environmental Engineering", May 19–20, 2011, Villnius, Lithuania: selected papers, vol. 3. Sustainable Urban development. Roads and Railways. Technologies of Geodesy and Cadastre. Vilnius: Technika, 1269–1277.
- Krikstaponis, B.; Parseliunas, E.; Petroskevicius, P.; Putrimas, R.; Urbanas, S.; Zakarevicius, A. 2007. Realization of the Vertical Datum and Height System of Lithuania, *Harita Dergisi* 18: 142–147.
- Lang, H.; Sacher, M. 1995. Status and results of the adjustment and enlargement of the United European Levelling Network 1995 (UELN-95), in Report on the Symposium of the IAG Subcommission for the European Reference Frame (EUREF) held in Kirkkonummi. Finland. May 3–6, 1995, 86–96.
- Moritz, H. 1988. Geodetic Reference System 1980, in *Bulletin Géodésique. The Geodesists Handbook* 1988, Vol. 62, No 3. International Union of Geodesy and Geophysics, 348–358.
- Paršeliūnas, E.; Marozas, L.; Petroškevičius, P.; Zakarevičius, A.; Stankūnas, J.; Aksamitauskas, V. Č. 2010a. Formalization of the observations of the sea level variations using XML data schemas and scalable vector graphics format, *Journal of Vibroengineering* 12: 659–665.
- Paršeliūnas, E.; Obuchovski, R.; Birvydienė, R.; Petroškevičius, P.; Zakarevičius, A.; Aksamitauskas, V. Č.; Rybokas, M. 2010b. Some issues of the national gravimetric network

development in Lithuania, Journal of Vibroengineering 12: 685–690.

- Parseliunas, E.; Petroskevicius, P.; Sleiteris, E. 1998. National report of Lithuania, in *Report on the Symposium of the IAG Subcommission for the European Reference Frame (EUREF) held in Bad Neuenahr–Ahrweiler. June 10–13, 1998, 187–* 189.
- Paršeliūnas, E.; Sacher, M.; Ihde, J. 2000. Preparation of Lithuanian levelling network data for United European levelling network, *Geodezija ir kartografija* [Geodesy and Cartography] 36(4): 171–186.
- Petroškevičius, P. 2000. Evaluation of equipotential surfaces non-paralellity, *Geodezija ir kartografija* [Geodesy and Cartography] 26(2): 53–56.
- Petroškevičius, P. 2004. *Gravitacijos lauko poveikis geodeziniams matavimams*. Vilnius: Technika. 290 p.
- Petroškevičius, P.; Popovas, D.; Krikštaponis, B.; Putrimas, R.; Būga, A.; Obuchovski, R. 2008. Estimation of gravity field non-homogeneity and variation for the vertical network observations, in *The 7th International Conference "Environmental Engineering": selected papers. May 22–23, 2008, Vilnius, Lithuania.* Vilnius: Technika, 1439–1445. ISBN 978-9955-28-265-5.
- Putrimas, R. 1999. Elimination of the influence of vertical refraction without measuring the temperature gradient, *Geodezija ir kartografija* [Geodesy and Cartography] 25(2): 88–90.
- Sacher, M.; Ihde, J.; Celms, A.; Ellmann, A. 1999. The first UELN stage is achieved. further steps are planned, in *Report on the Symposium of the IAG Subcommission for the European Reference Frame (EUREF) held in Prague. June 2–5, 1999, 87–94.*
- Sacher, M.; Lang, H.; Ihde, J. 1998. Status and results of the adjustment and enlargement of the United European levelling network 1995 (UELN-95), in *Report on the Symposium* of the IAG Subcommission for the European Reference Frame (EUREF) held in Bad Neuenahr–Ahrweiler. June 10–13, 1998, 131–141.
- Schoch, H. 1995. Beschreibung des Programmsystems HOENA. Institut f
  ür Angewandte Geod
  äsie. Leipzig. M
  ärz 1995. 12 p. (draft).
- Skeivalas, J. 2000. Research of refraction influence for levelling, Geodezija ir kartografija [Geodesy and Cartography] 26(4): 160–163.
- Skeivalas, J.; Paršeliūnas, E.; Putrimas, R.; Šlikas, D. 2009. Kodinių niveliavimo matuoklių kalibravimo tikslumas taikant kovariacines funkcijas, *Geodezija ir kartografija* [Geodesy and Cartography] 35(2): 43–46. ISSN 1392-1541.
- Torge, W. 1989. *Gravimetry*. Berlin, New York: de Gruyter. 465 p.
- Zakarevičius, A.; Puzienė, R. 2010. Išmatuotų aukščių redukavimas įvertinat vertikaliuosius Žemės paviršiaus judesius, *Geodezija ir kartografija* [Geodesy and Cartography] 36(2): 50–56.
- Zakarevičius, A.; Šliaupa, S.; Paršeliūnas, E.; Stanionis, A. 2008. Deformation of geodetic network based on GPS data in the Baltic region, *Geodezija ir kartografija* [Geodesy and Cartography] 34(4): 122–126.

http://dx.doi.org/ 10.3846/1392-1541.2008.34.122-126

**Ivars ALEKSEJENKO.** M. Sc. Eng. Latvian Geospatial Information Agency., Dept of Geodesy and Cartography, O. Vācieša iela 43., LV-1004 Riga, Latvia. Ph +371 2 61 65 5678, Fax +371 6 706 4209, e-mail: *ivars.aleksejenko@lgia.gov.lv.* 

Author of more than 5 scientific publications. Participated in a number of international conferences.

Research interests: gravity field and measurements, height system and geopotential number, adjustment of geodetic network, quasi-geoids modelling, geodetic works in civil aviation.

Janis SAKNE. Latvian Geospatial Information Agency, Dept of Geodesy and Cartography, O. Vācieša iela 43., LV-1004 Riga, Latvia. Ph +371 2 63 34 6512, Fax +371 6 706 4209, e-mail: *janis.sakne@lgia.gov.lv.* 

Author of more than 2 scientific publications.

Research interests: levelling network and height system, adjustment of geodetic network, geodetic works in civil aviation.

Maris KALINKA. Assoc. Prof., Dr. Sc. Eng. Riga Technical University, Dept of Geomatics, Azenes iela 16/20., LV-1048 Riga, Latvia. Ph +371 6 708 9263, e-mail: *maris.kalinka@rtu.lv*. Doctor of Science (2008).

Author of more than 20 scientific publications. Participated in a number of international conferences.

Research interests: terrestrial laser scanning, height system and geopotential number, adjustment of geodetic network.

**Martins REINIKS.** Assoc. Prof., M. Sc. Eng. Riga Technical University, Dept of Geomatic, Äzenes iela 16/20., LV-1048 Riga, Latvia. Ph +371 6 708 9263, e-mail: *martins.reiniks@rtu.lv*.

Author of more than 10 scientific publications Participated in a number of international conferences.

Research interests: establishment of geodetic network, height and coordinate system, adjustment of geodetic network, spatial images.

**Ausra KALANTAITE.** Deputy Director of the Land Politics Department of the Ministry of Agriculture, Vilnius (Ph. + 370 5 2398 446), doctoral student at Vilnius Gediminas Technical University (Ph +370 5 274 4703), e-mail: *ausra.kalantaite@vgtu.lt*.

Graduated from Vilnius Gediminas Technical University (master of Geodesy and Cartography, 1997). Participation in projects: Development of the Land Parcel Identification System in Lithuania (2002–2003), Land Parcel Identification System and Block Database Update in Lithuania (2004–2006).

Research activities: digital mapping and GIS, digital elevation models, LIDAR.

**Boleslovas KRIKSTAPONIS.** Assoc. Prof., Dr. Dept of Geodesy and Cadastre, Vilnius Gediminas Technical University, Saulėtekio al. 11, LT-10223 Vilnius, Lithuania. Ph +370 5 274 4703, Fax +370 5 274 4705, e-mail: *boleslovas.krikstaponis@vgtu.lt*.

Doctor at VGTU (2002).

Research interests: calibration of geodetic instruments, engineering geodesy.

**Eimuntas Kazimieras PARSELIUNAS.** Assoc. Prof., Dr at the Department of Geodesy and Cadastre, Vilnius Gediminas Technical University, Saulėtekio al. 11, LT-10223 Vilnius, Lithuania. Ph +370 5 274 4703, Fax +370 5 274 4705, e-mail: *eimis@vgtu.lt.* 

Doctor of Science (1992).

The author of two teaching books and more than 50 scientific papers. Participated in a number of international conferences.

Research interests: graphs theory in geodesy, adjustment of geodetic networks, geoinformation systems, establishment of geodetic and gravimetric networks.

**Petras PETROSKEVICIUS.** Prof., Doctor Habil. Vilnius Gediminas Technical University. Dept of Geodesy and Cadastre, Saulėtekio al. 11, LT-10223 Vilnius, Lithuania. Ph +370 5 274 4703, Fax +370 5 274 4705, e-mail: *petras.petroskevicius@vgtu.lt*.

Author of 1 monograph and more than 120 scientific publications. Participated in many international conferences.

Research interests: determination of the Earth's satellites orbits, research of the Earth's gravity field by means of satellite geodesy and gravimetric methods, establishment of geodetic and gravimetric networks.

**Povilas VISKONTAS.** Eng., Geodetic Institute, Vilnius Gediminas Technical University. Saulėtekio al. 11, LT-10223 Vilnius, Lithuania. Ph +370 5 274 4703, Fax +370 5 274 4705, e-mail: *povilas.viskontas@vgtu.lt.* 

Eng of Applied Geodesy at VGTU (1973).

Research interests: engineering geodesy, establishment of geodetic and gravimetric networks.